## **Newsham**

# 1018 - Land West of High Lane, East of the Pumping Station Scale: 1:2,500









## **Newton Le Willows**

## 1009 - Land adjacent to Ivy Crescent and Station Road Scale: 1:1.250 421400 LACMIOLI-IC-MAIIOMS Forge. Cottagé Hall The Forge PO. Play Area 79.6m Bridge House Council Level Houses Meadow View © Crown copyright and database right 2021. OS Licence number 0100018642.



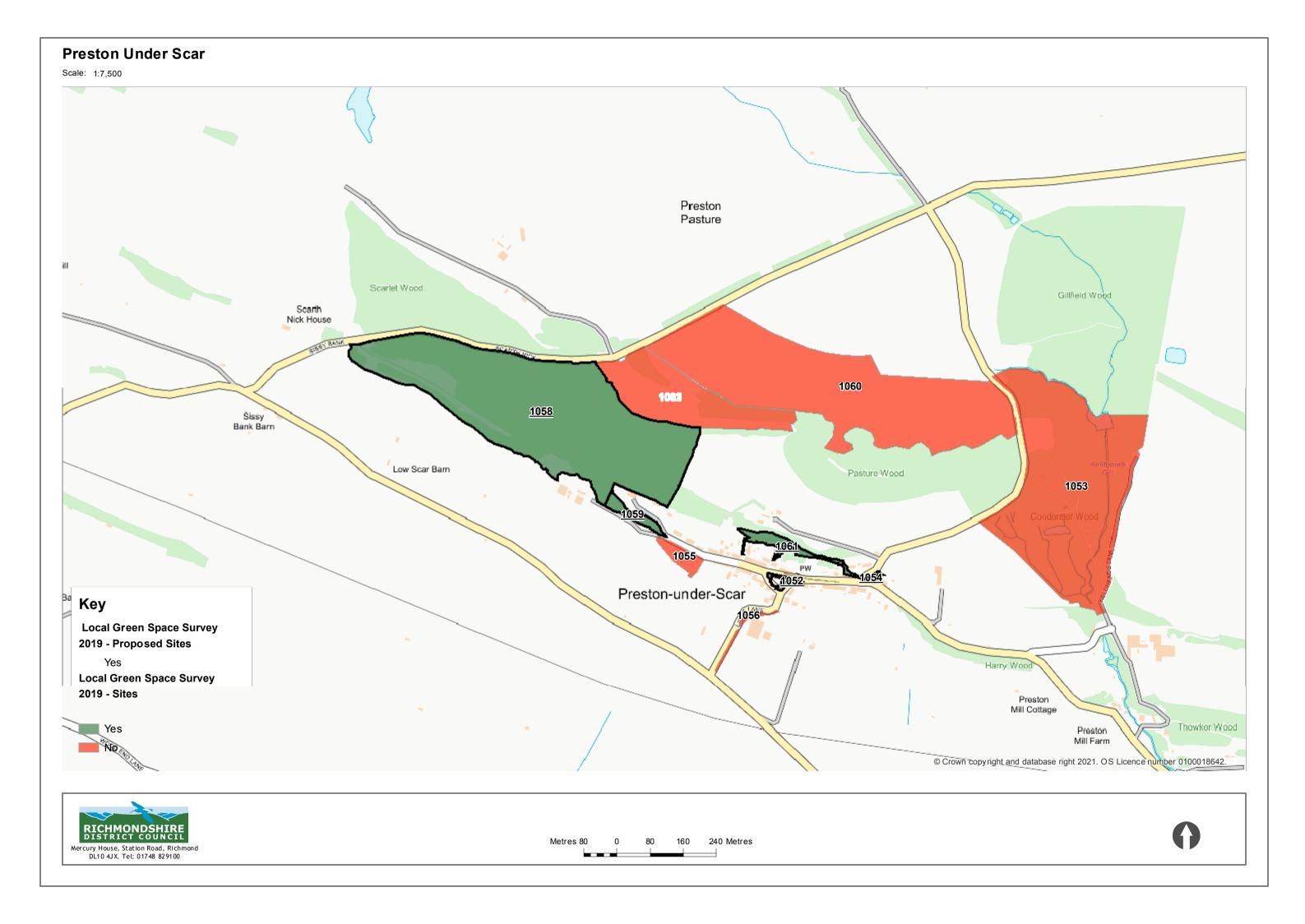
421200





421400

# **Preston Under Scar**



#### 1052 - Playground, Centre of Preston Under Scar Scale: 1:1.250 407000 Sunshine Trough Cottage West End Cottage Preston Moor Somer set Farm Church Sunshine Cottage Dale Cottage Hillcrest Greycott 1052 491100 Fern Garthfoot Sunny Holme Lea 1057 ⊫Hillside 1052 Greystones Jubilee House The Orchard Scar House Penhill Oberdale Prospect Mallyan Wynd View



207.6m



407000

Braeside

/215.8m

Underscar

The Manor House House

© Crown copyright and database right 2021. OS Licence number 0100018642.

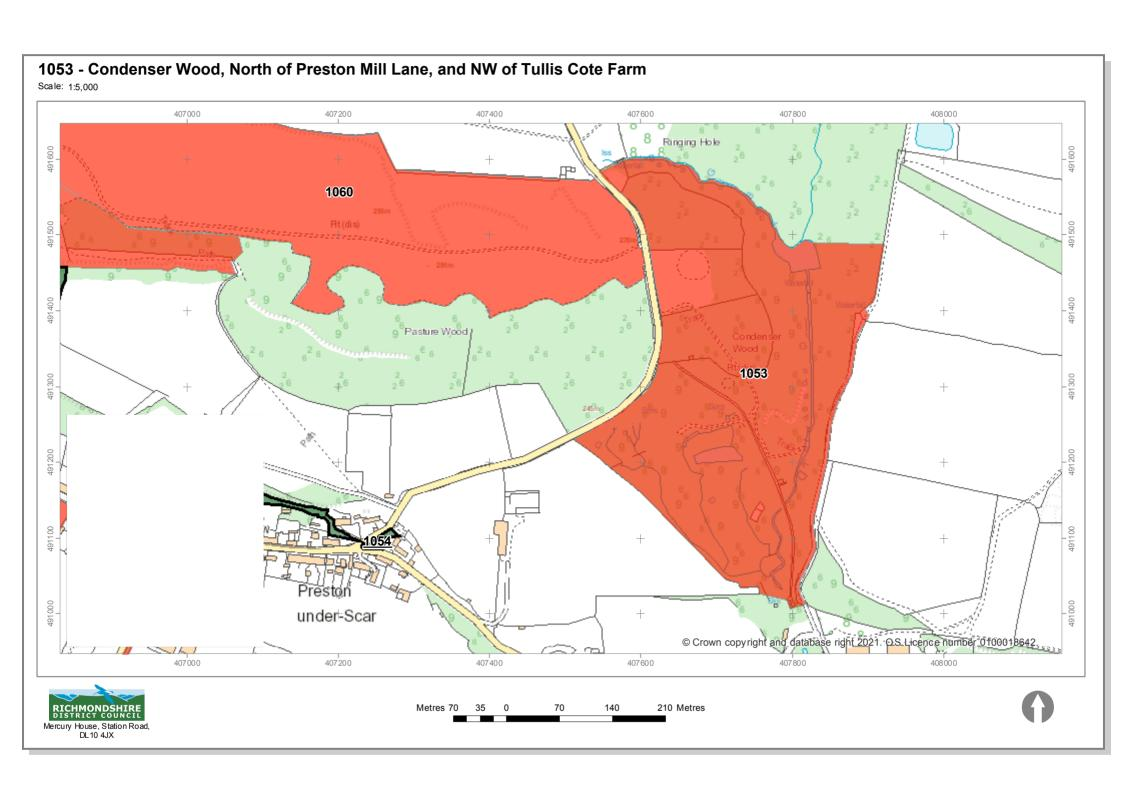


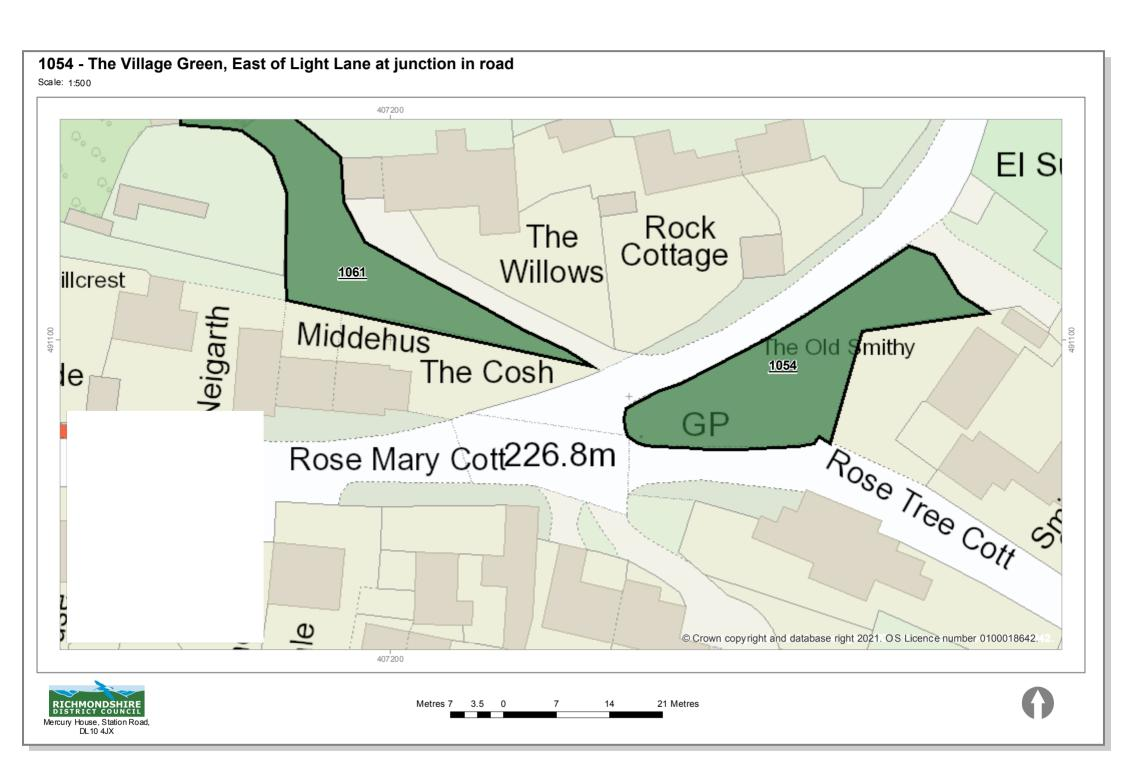
Mi

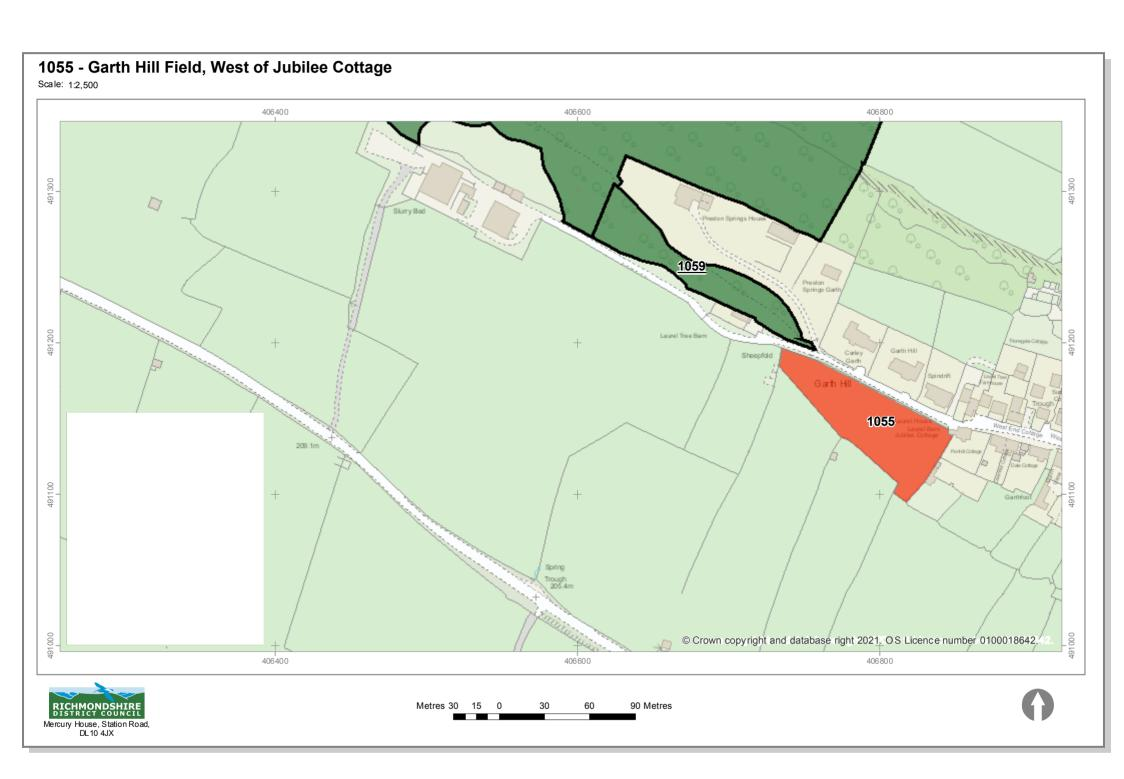
Ros

Archway Cottage

Emcot







# 1056 - The grass verge along the east side of Light Lane Scale: 1:2.500 406600 406800 407000 1052 1056 Moor Hou se Farm Tumulus © Crown copyright and database right 2021. OS Licence number 0100018642. 406600 406800 407000 Metres 30 15 90 Metres

Mercury House, Station Road, DL 10 4JX



### 1057 - Pavement, South of properties starting at Punchbowl House and ending at Neigarth

Scale: 1:1.250



Metres 10 5 0

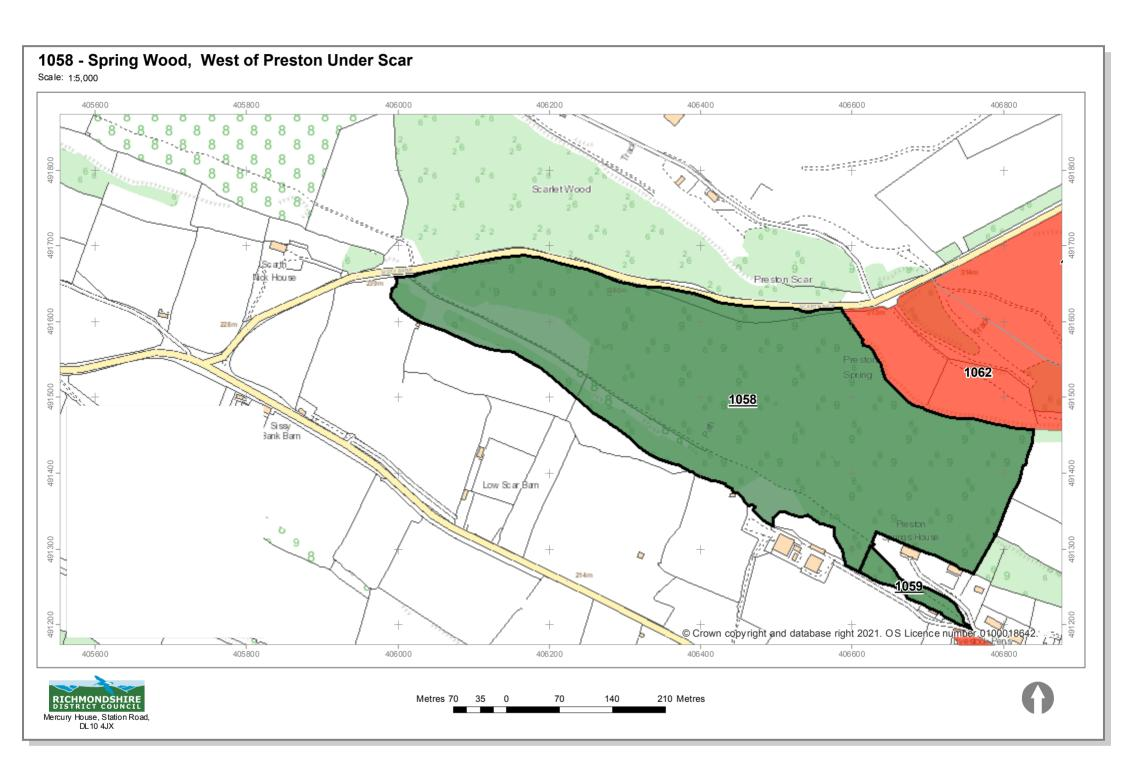
10

20

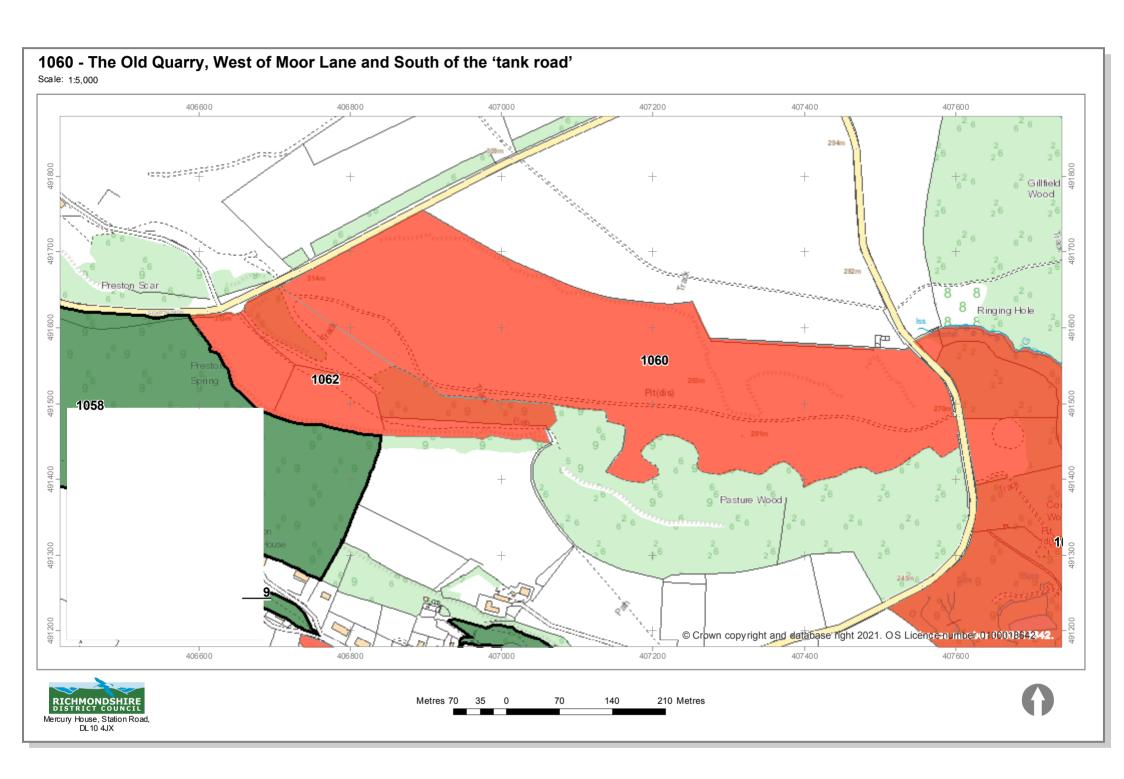
30 Metres



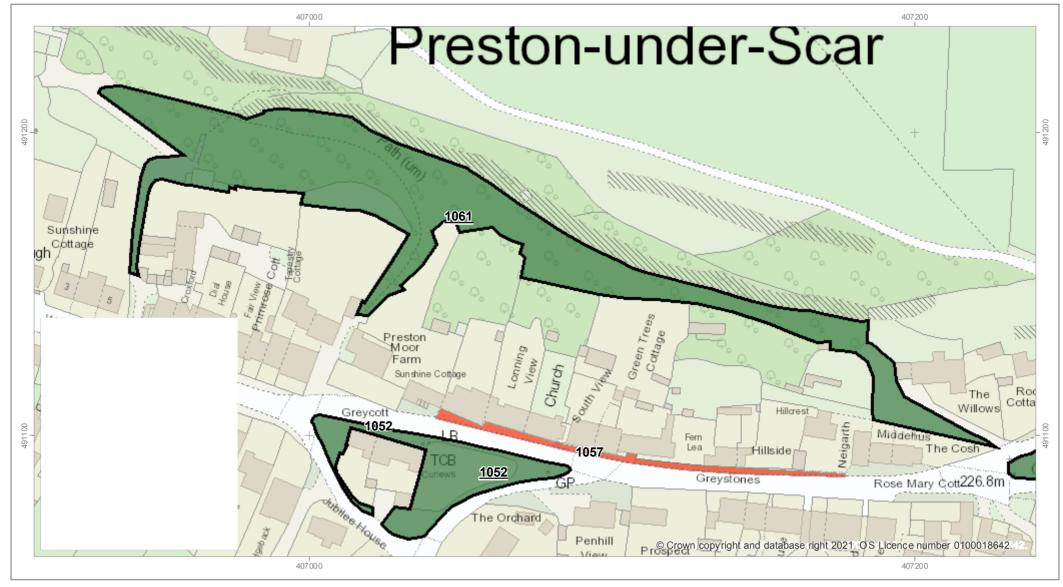








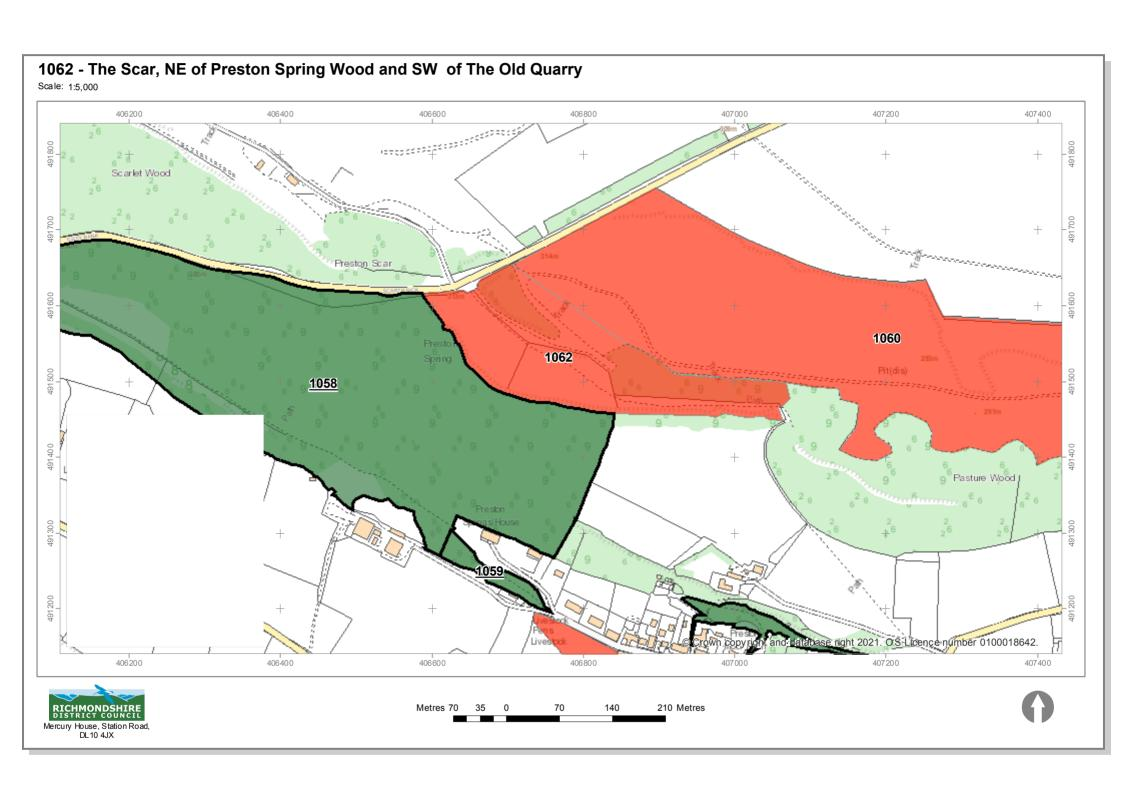
# 1061 - The Stanney, North of housing Scale: 1:1,250











# Redmire

#### 1022 - Village Green, Quoits Pitch

Scale: 1:1.250

