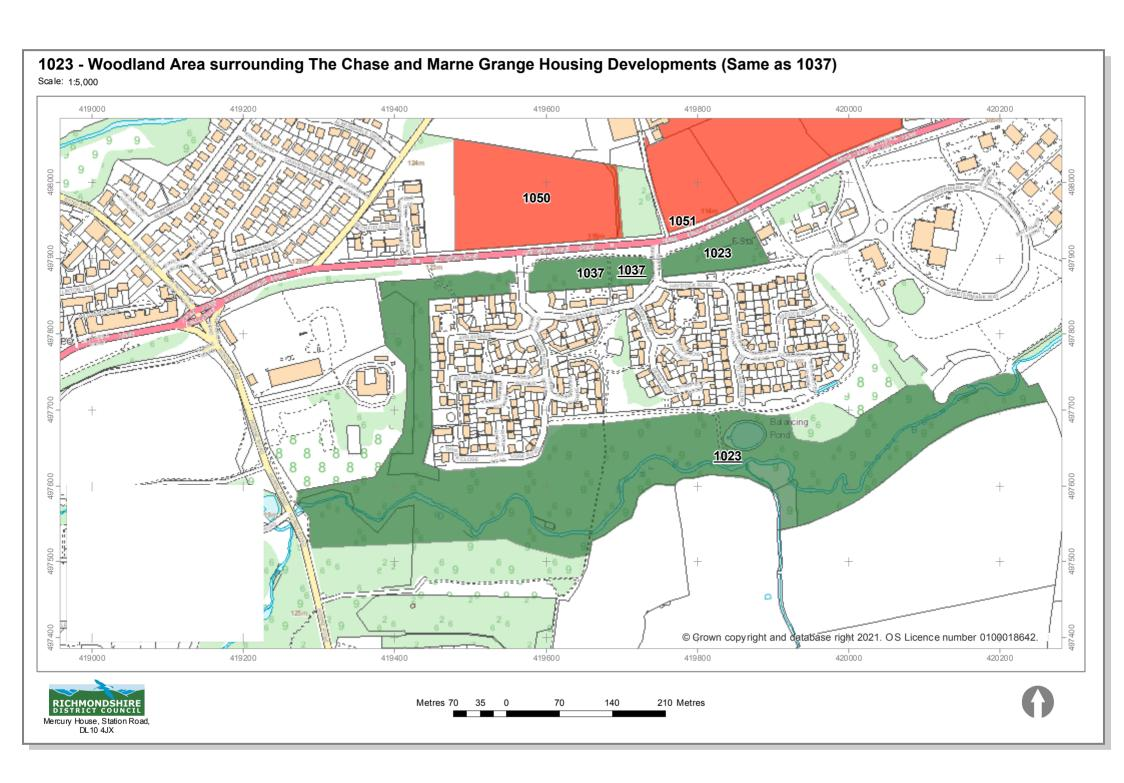
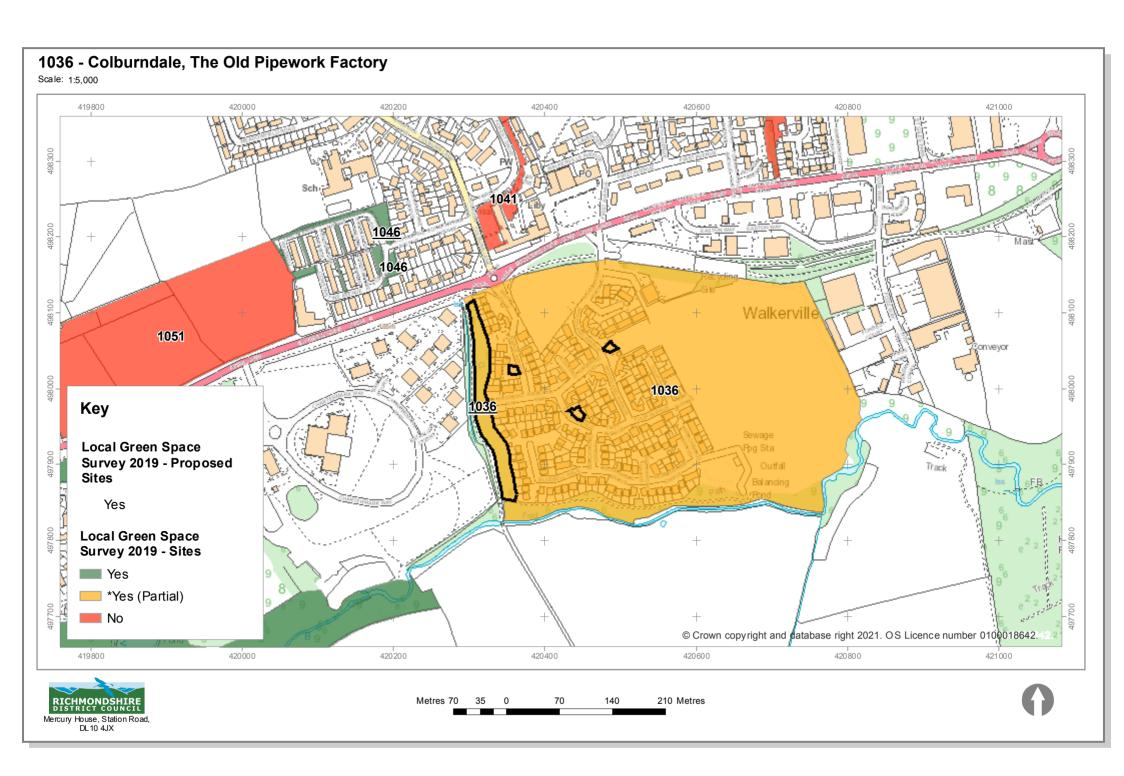
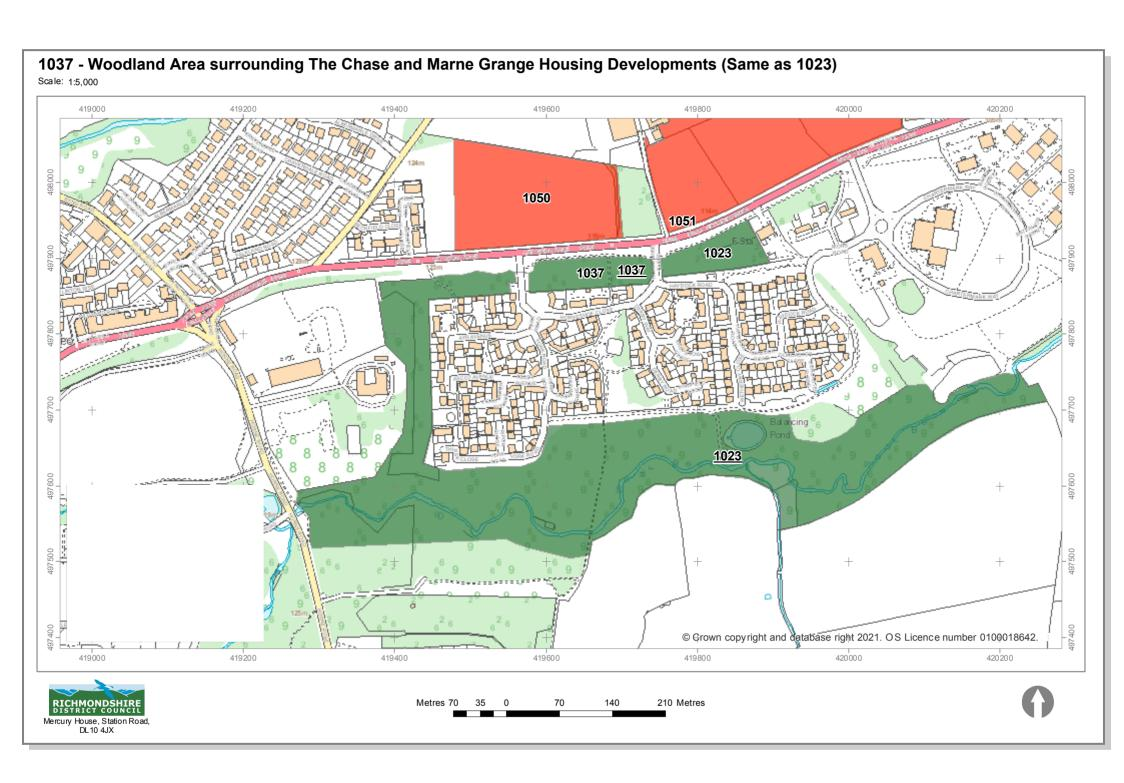
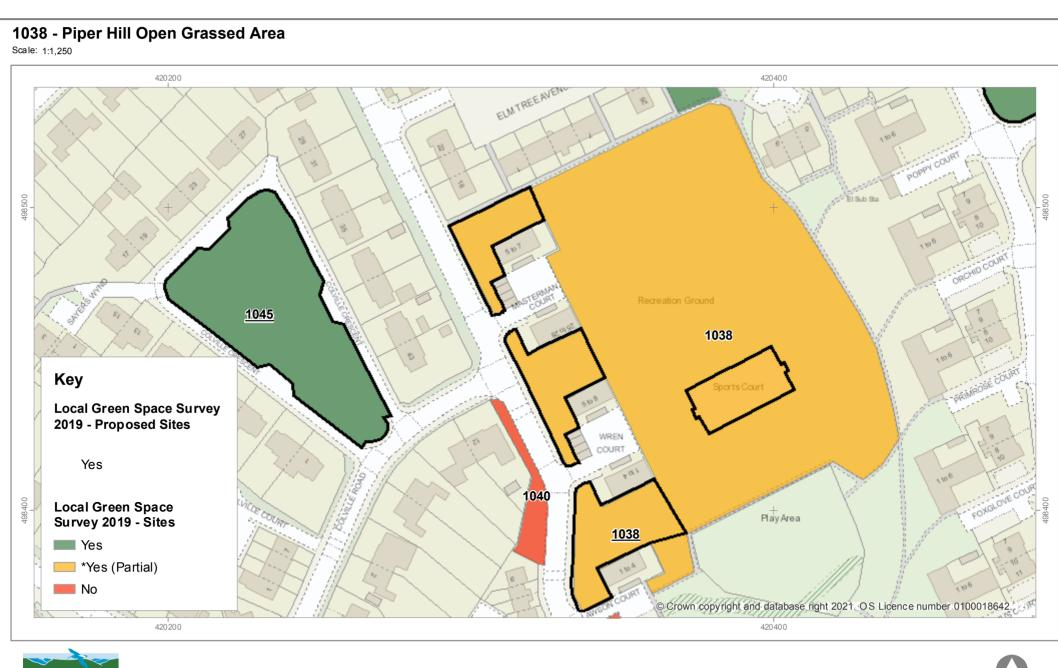
Colburn

Colburn Scale: 1:7,500 1041 brary Walkerville 1051 1050 1037 tation 10231023 Horse AYR AVENUS Park Wood 1037 Key Local Green Space Survey 2019 - Proposed Sites Norway Wood Plodmire Wood **Local Green Space Survey** 2019 - Sites Yes CUNNINGHAM ROAD *Yes (Partial) No. © Crown copyright and database right 2021. OS Licence-number 0100018642. 160 240 Metres Mercury House, Station Road, Richmond DL10 4JX. Tel: 01748 829100











Mercury House, Station Road, DL 10 4JX



1039 - Grass Patch at junction of Sutton Avenue and Forest Drive Scale: 1:1.250 El Sub Sta 1042 1039 WALNUT AVENUE 1042 © Crown copyright and database right 2021. OS Licence number 0100018642.42.



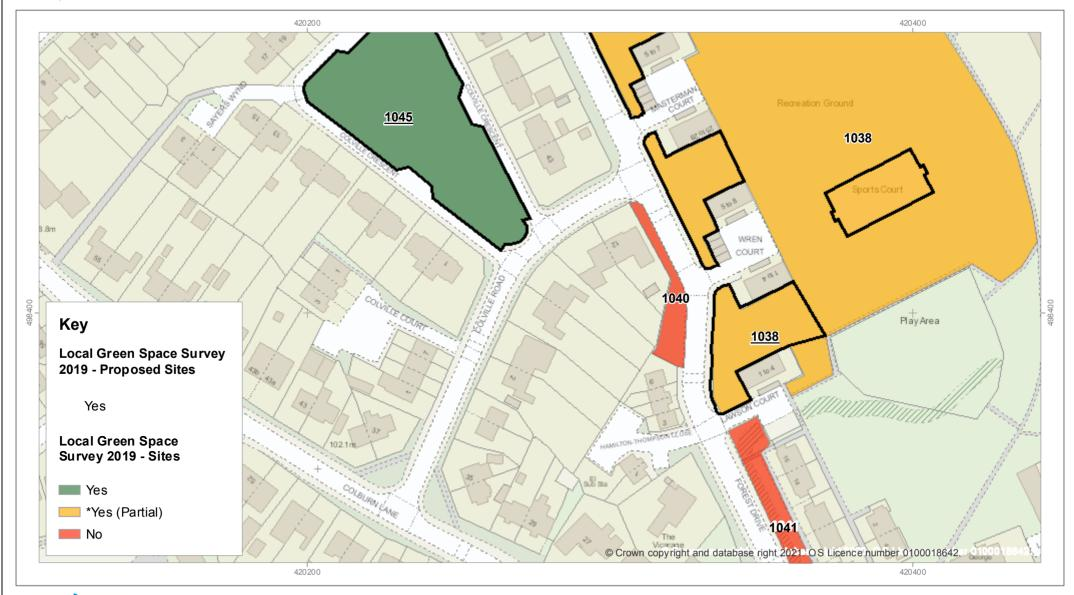


420200




1040 - Grassed area to north of Hamilton Thompson Court

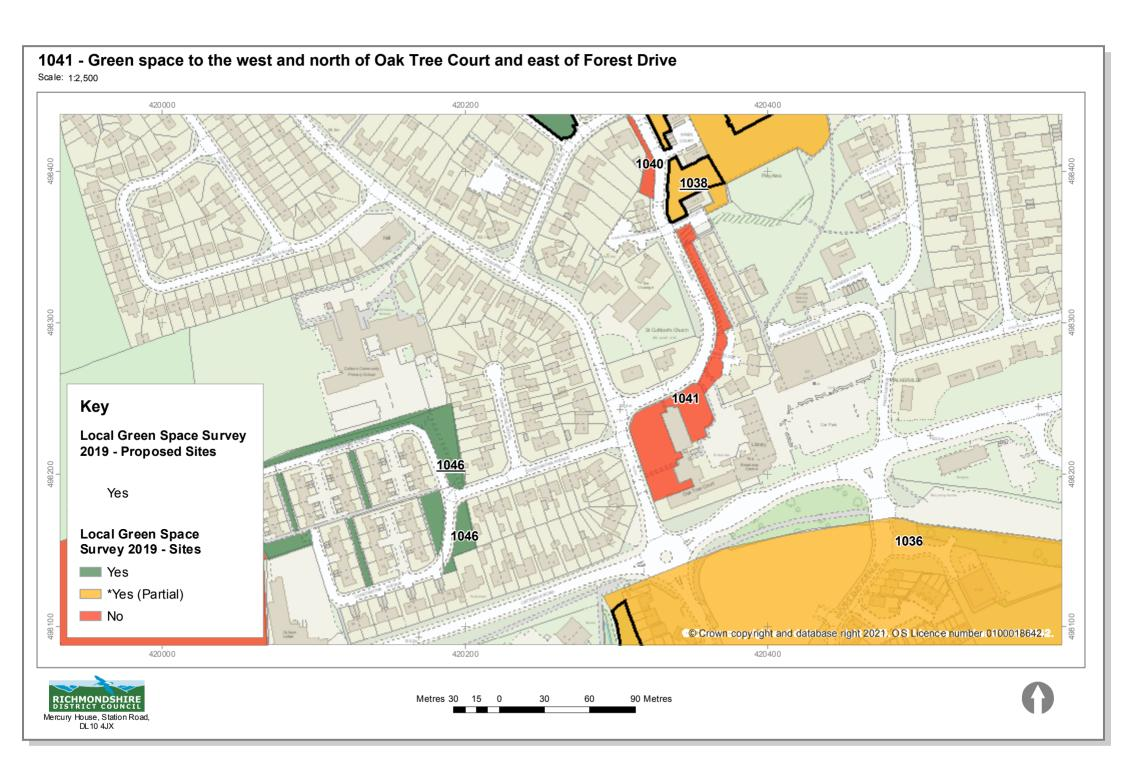
Scale: 1:1.250













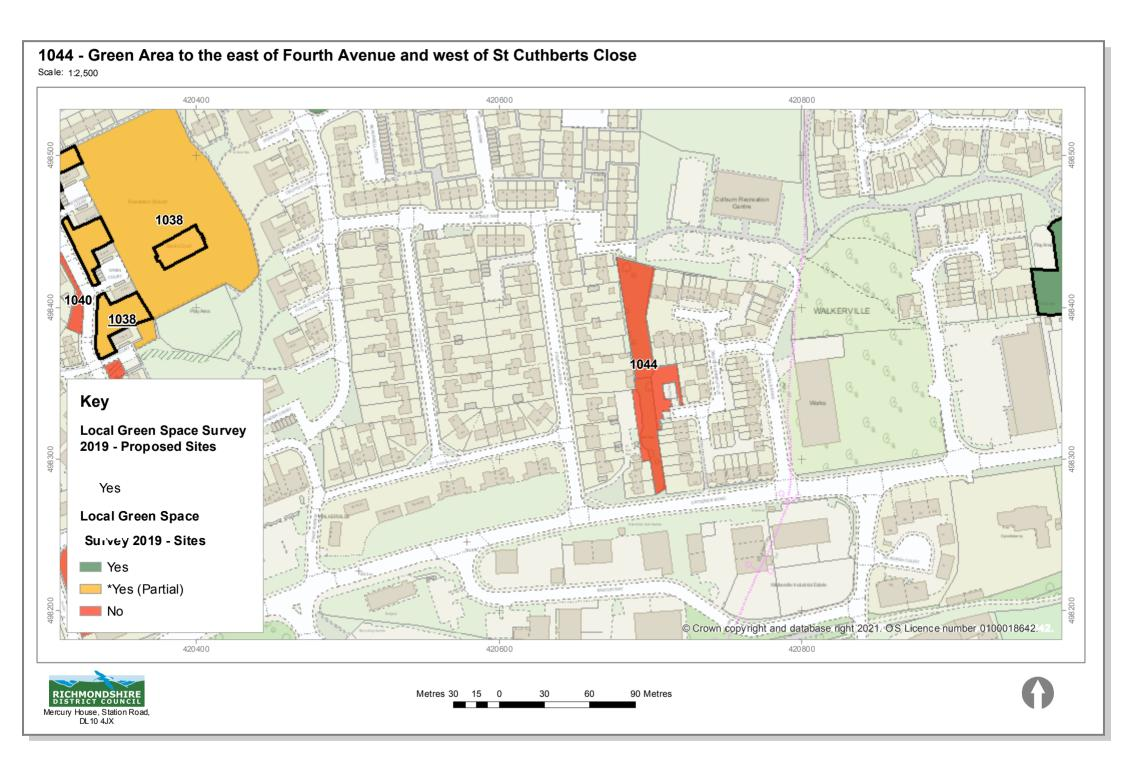
1043 - Grassed area at the junction of Forest Drive and Peppermint Drive Scale: 1:1.250 420400 420600 El Sub Sta HIGHSTEAD WAY El Sub Sta Chester N Walk 1042 Thistle Walk 1043 Key **Local Green Space Survey** 2019 - Proposed Sites Yes





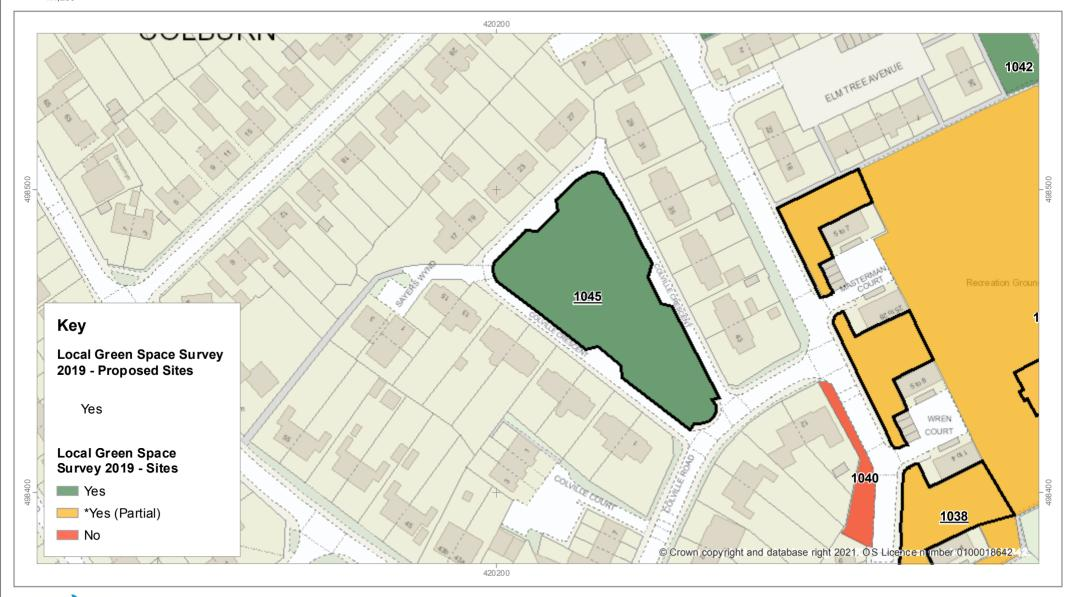






1045 - Grass area at Colville Crescent

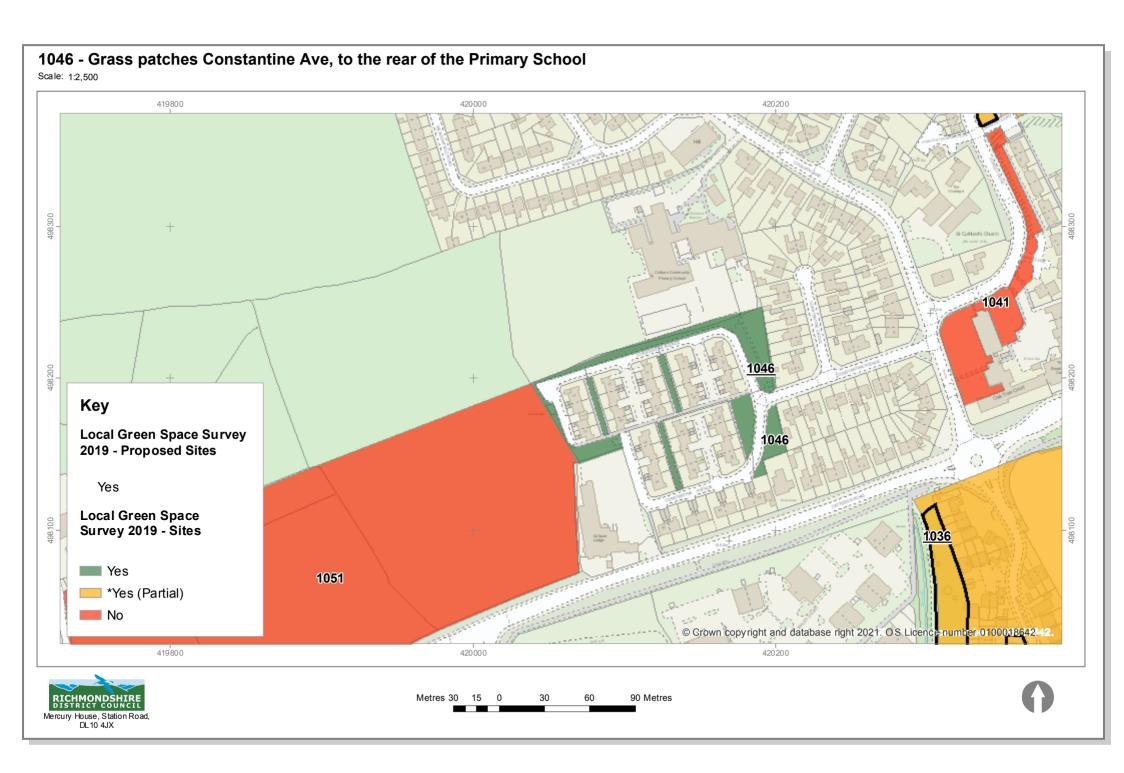
Scale: 1:1.250

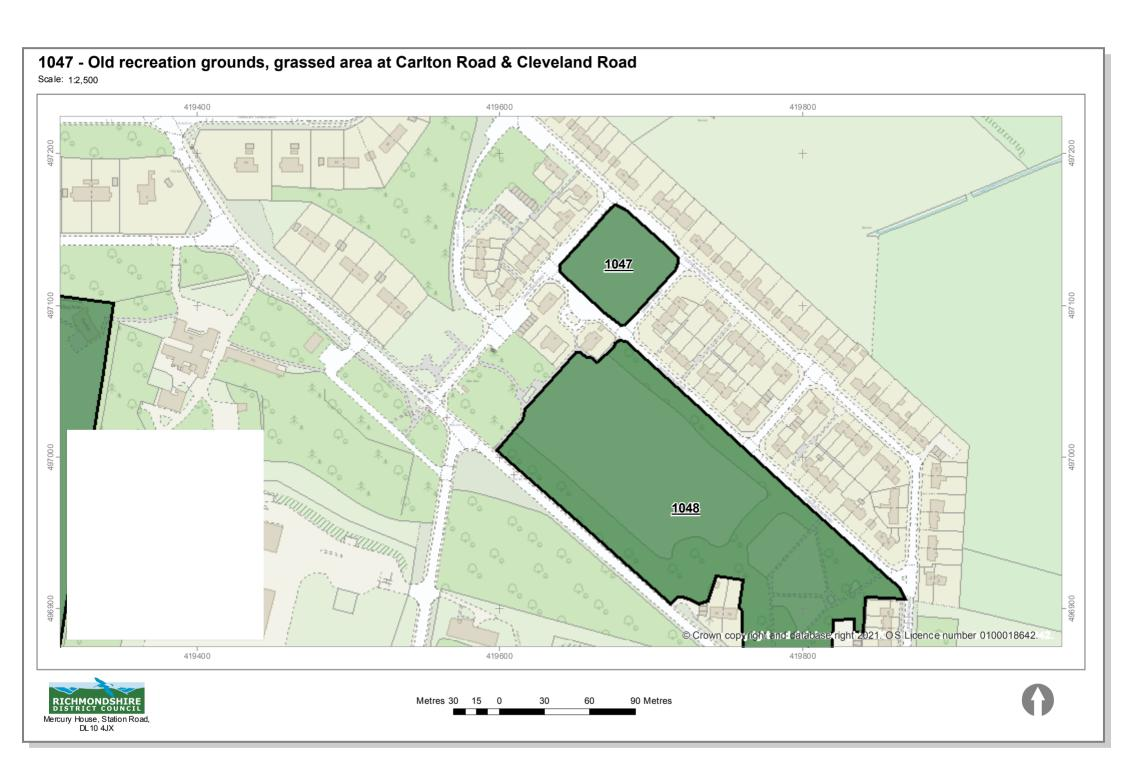




















1049 - Old recreation grounds, land NW of Somme Barracks Scale: 1:2.500 419000 419200 419400 1049 © Crown copyright and database right 2021. OS Licence number 0100018642. 419000 419200 419400 Metres 30 15 90 Metres Mercury House, Station Road, DL10 4JX

